

Cummeennabuddoge Wind Farm



Figure 8-6 Aquatic Sampling Locations Overview



 \wedge

- Site boundary
- ▲ Proposed Turbine Location
 - Freshwater Pearl Mussel survey reach
- Fish habitat, Fish survey, Biological and Physico-chemical surveys \bigcirc undertaken
- Fish habitat, Fish survey and Biological surveys undertaken
- Fish habitat and Biological surveys undertaken







Scale @ A3: 1:75,000



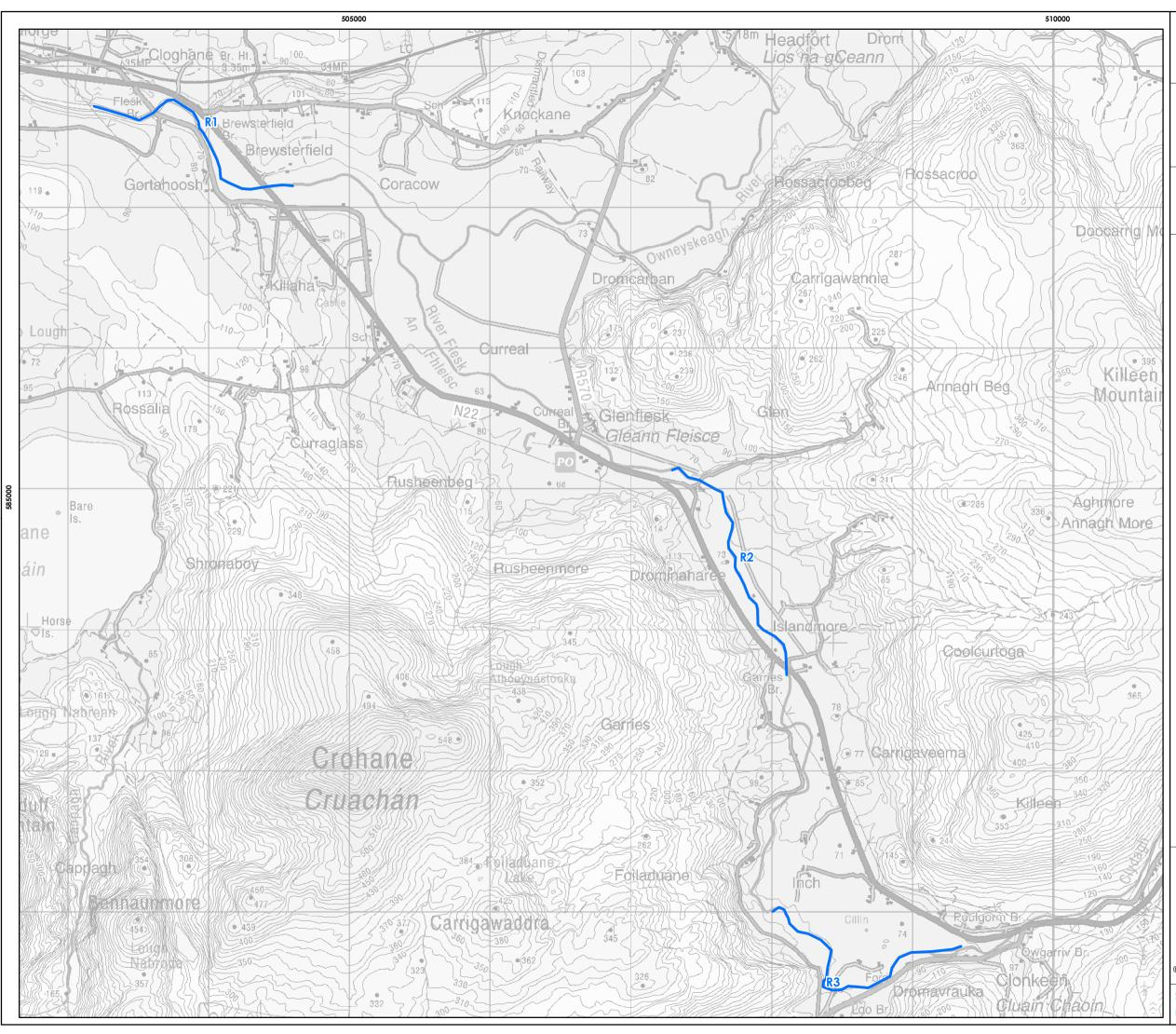
3

Ordnance Survey Ireland Licence No EN0013720 © Ordnance Survey Ireland and Government of Ireland

26/10/2023

TI01e

61253/EC/047a Drawn by: KM Checked by: TH Approved by: MS



Cummeennabuddoge Wind Farm



Figure 8-6 Aquatic Sampling Locations Map 1

<u>Key</u>









Ν

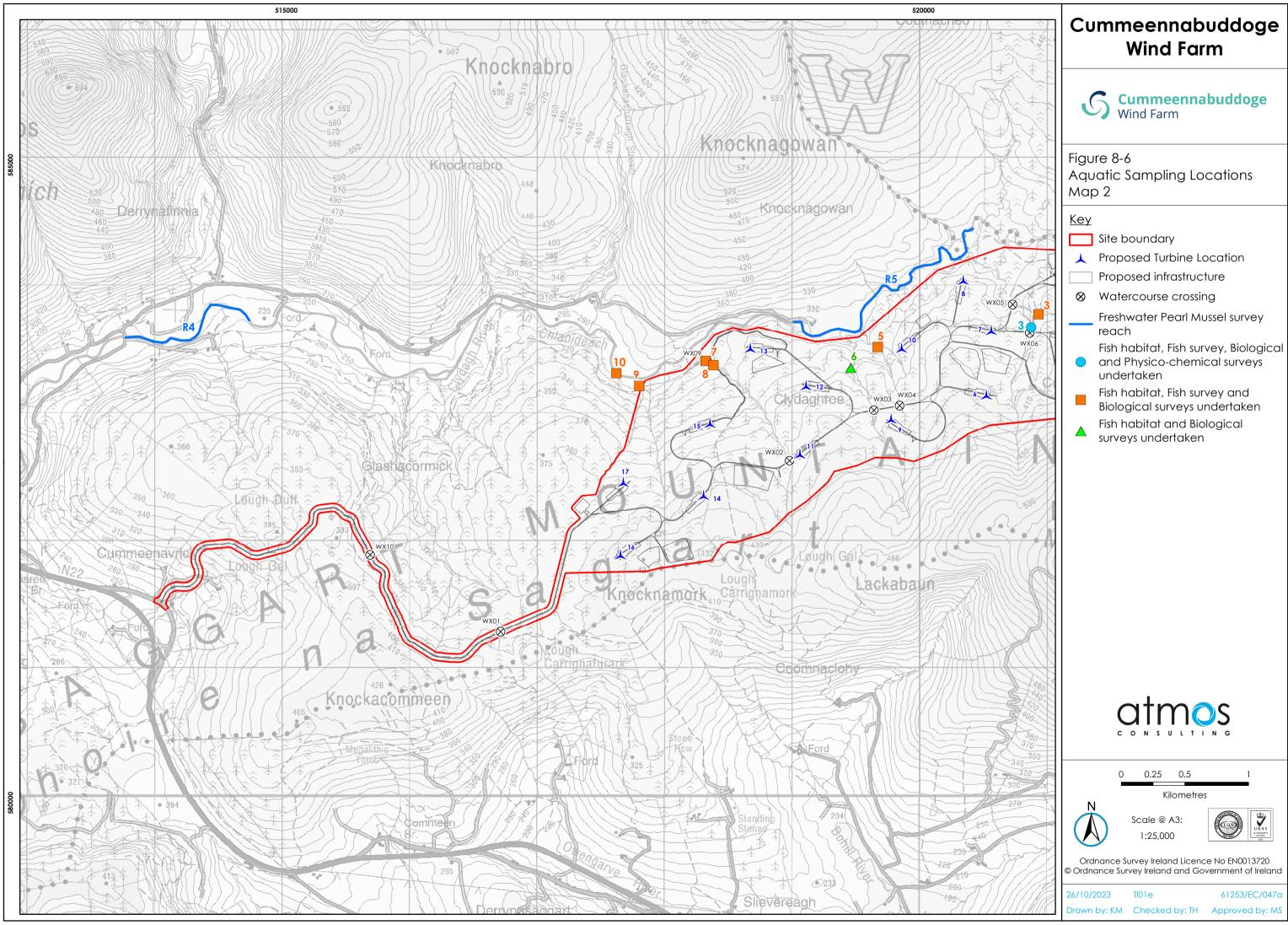
A



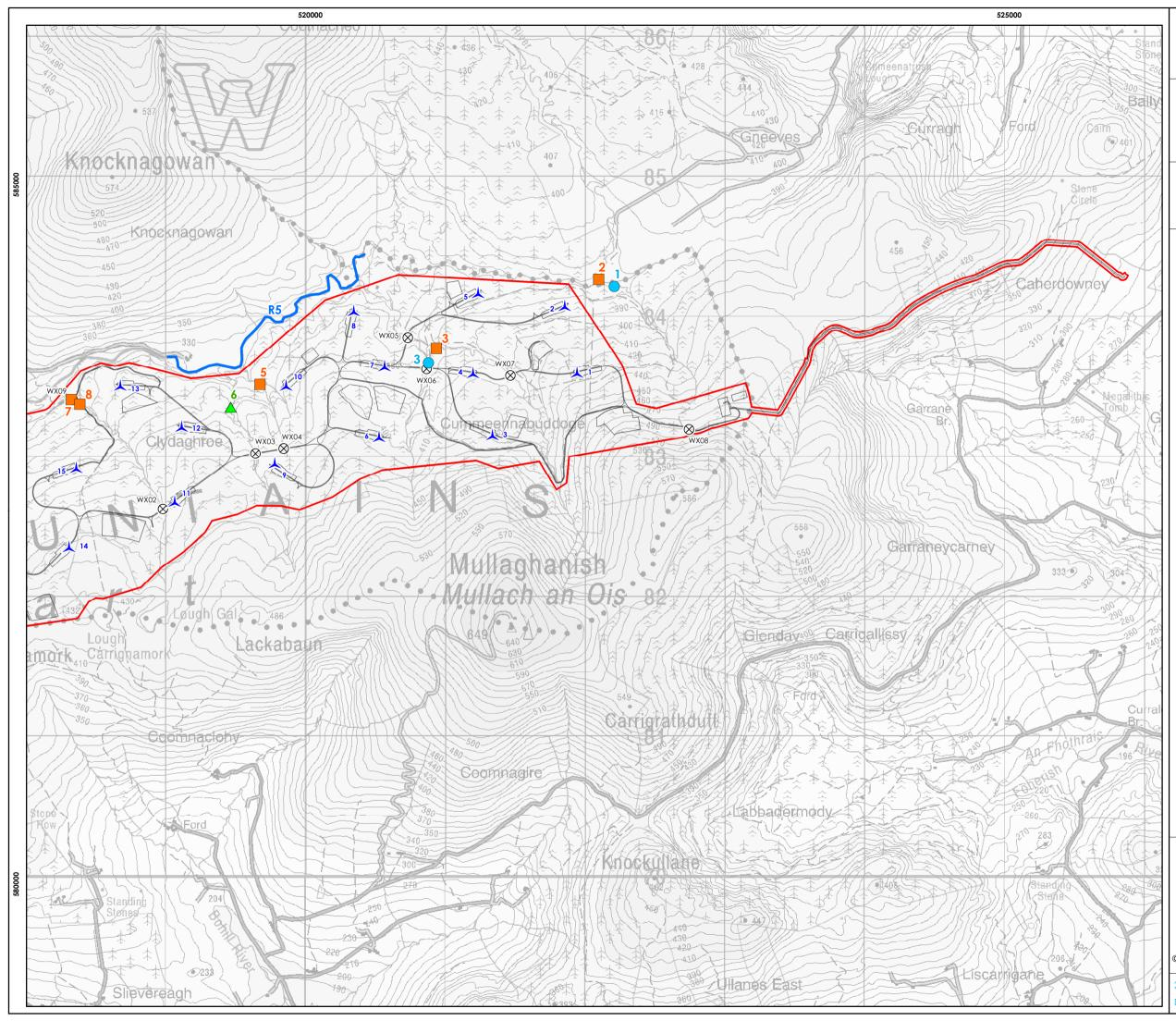
Ordnance Survey Ireland Licence No EN0013720 © Ordnance Survey Ireland and Government of Ireland

 26/10/2023
 TI01e
 61253/EC/047c

 Drawn by: KM
 Checked by: TH
 Approved by: MS







Cummeennabuddoge Wind Farm



Figure 8-6 Aquatic Sampling Locations Map 3



- Site boundary
- ▲ Proposed Turbine Location
- Proposed infrastructure
- ⊗ Watercourse crossing
- Freshwater Pearl Mussel survey reach
- Fish habitat, Fish survey, Biological and Physico-chemical surveys undertaken
- Fish habitat, Fish survey and Biological surveys undertaken
 Fish habitat and Biological surveys undertaken





Scale @ A3: 1:25,000



Ordnance Survey Ireland Licence No EN0013720 © Ordnance Survey Ireland and Government of Ireland

 26/10/2023
 TI01e
 61253/EC/047a

 Drawn by: KM
 Checked by: TH
 Approved by: MS